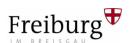


# The Mooswald Marteloscope

Field guide







## Freiburg City Forest

Freiburg, often referred to as the "green city", is located in the Upper Rhine valley adjacent to the Black Forest in the East. The forest of Freiburg covers an area of 5,200 ha thus being exceptionally large for a communal forest. Around 60 % of the forest are located in the mountainous regions of the Black Forest while 40 %, entitled 'Mooswald,' are found in the lowlands of the Rhine valley. The forest area extends from 200 in the valley to nearly 1,300 m.a.s.l. The Freiburg City Forest is dominated by the deciduous tree species beech and oak, while Norway spruce, Silver and Douglas fir constitute the most common conifers. It has been Forest Stewardship Council (FSC) certified already as early as 1999.

The 'Mooswald' forest consists mainly of thermophilous deciduous tree species. The once floodplain forests were heavily drained in former times which considerably affected water tables and forest composition. However, they are still referred to as riparian forests having been typical for these sites in the past. Forest restoration activities are ongoing in forest areas with the aim of again raising ground water levels.

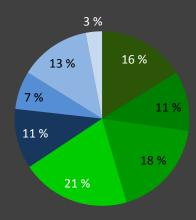


### ....in figures

4,831 ha Total forest area 8.7 m<sup>3</sup>/ha Annual increment

369 m³/ha

Actual average stock



Beech Oak Maple, Ash Other broadleaved spec. Spruce Silver fir ■ Douglas fir

■ Other coniferous spec.

Broadleaves

Conifers

7.5 m<sup>3</sup>/ha

is the annual cutting rate

36,000 m<sup>3</sup>

is the total annual cutting rate

 $4.000 \text{ m}^3$ 

of fuelwood is sold to residents of Freiburg

86 %

of forest area are single tree harvest and group selection stands

of total forest area are managed as continuous cover forests

# **Biodiversity concept**



Forest management in the Freiburg City Forest aims at incorporating nature and species conservation goals and the protection of natural development processes to its commercially used forests.

Already in 1994, the enterprise set aside a forest reserve and adopted a deadwood concept (1996).

46 so-called 'deadwood areas' of around 1 ha have so far been designated for natural development with a spacing of about 1 km.

The selection of these set-aside areas is based on the presence of rare and/or protected species, the age of a stand or tree group, habitat continuity and the display of rare or important microhabitat structures.

The network of set-asides is complemented by 60 so called 'veteran and dead tree groups' of 0.1 -

0.3 ha in size. Those serve as so called 'stepping stones'. They should display special tree microhabitats such as large tree cavities, aeries or already recorded breeding or resting areas of protected species.

Spatial distribution of tree microhabitats plays a key role as driver of biodiversity. Therefore the city forest has given high importance to the connectivity of the different area elements. In addition individual habitat trees displaying valuable tree microhabitats are protected in regularly managed forests.

The Freiburg City Forest has also designated 5 'reference areas' with an average size of 22 ha in the course of FSC-certification. Due to their size they allow for observing and learning about natural development processes in forests.

# ....in figures

**12** ha

Total size of 60 habitat tree groups

36 ha

Size of set-aside forest reserves

90 ha

Total size of 46 deadwood areas

**109** ha

Total size of 5 large reference areas

870 ha

Forest stands > 100 years

10.9 %

of total forest area are set-aside

44.3%

are designated as Natura 2000 sites

19.2 m³/ha

Average amount of deadwood

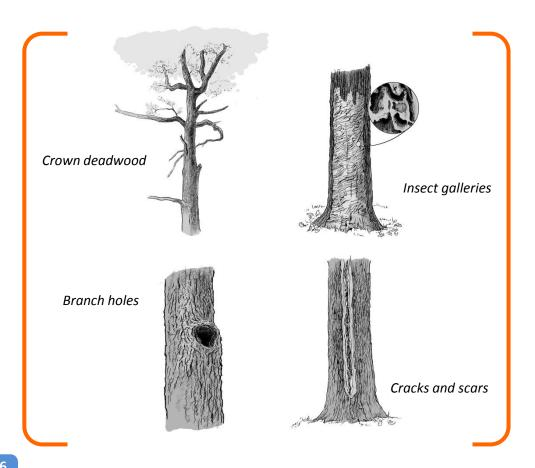


#### **Habitat structures**

Integrate+ gives particular attention to *habitat structures* in its Marteloscopes (M-scope). Large quantities of deadwood and a high density of old microhabitat-bearing trees are characteristic elements of natural forests, in particular in old-growth phases. These phases are often absent or rare in managed forests, even in forests under close-to-nature management. In selective harvests and thinnings, 'defective' trees displaying or potentially developing old-growth habitat structures are often removed.

Yet, an important share of forest biodiversity is strictly or primarily dependent on such elements for their survival, especially saproxylic species, being species depending on deadwood.

Most species dependent of old-growth phases and corresponding habitat structures have become rare. Conservation of biodiversity in commercial forest stands is thus linked to retaining such microhabitat structures.



# ....and Biodiversity



Dendrocopos medius



Myotis bechsteinii

Dicranum viride



Dorcus parallelipipedus



Rhagium mordax



Bombina variegata

#### Site conditions

Altitude: 215 m.a.s.l.

Forest ecological region: Upper Rhine Valley / Freiburg bay

Geology/ Bedrock: Limefree gravel (sedimented by

**Dreisam river in the Quaternary)** 

Soil types: Gleyic brown earth

Mean annual temperature: 11.4 °C

Annual precipitation: 860 mm

Natural forest community: Stellario-Carpinetum (anthropogenic)

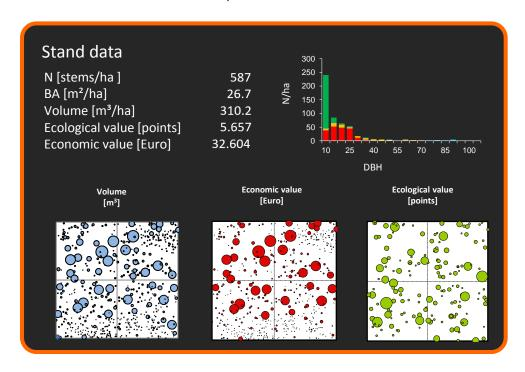
Stellario-Carpinetum forests occur on nutrient-rich, wet-dry or wet sites, often on river flood plains, hence covering slightly drier and less frequently flooded sites than true riparian forests.

Main tree species are *Quercus robur* and *Fraxinus excelsior* in the canopy layer and *Carpinus betulus* in the mid-layer. Typical herbaceous species are *Stellaria nemorum*, *Primula elatior* and *Ranunculus auricomus*.



#### **Stand characteristics**

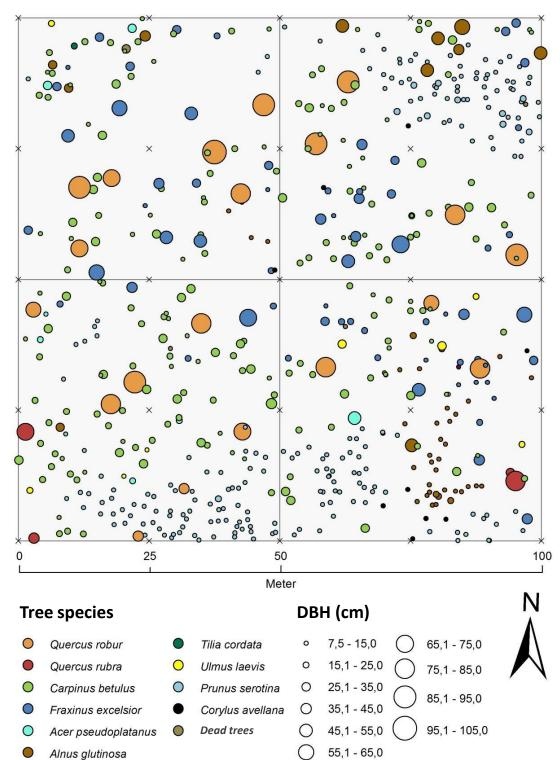
The Mooswald M-scope is located in a former coppice-with-standards forest of about 120 years. Older oak and ash trees are present above a dense understory of hornbeam and various other tree species.



The **volume (in m³)** of each tree is calculated based on DBH, tree height and a volume formula for crown wood.

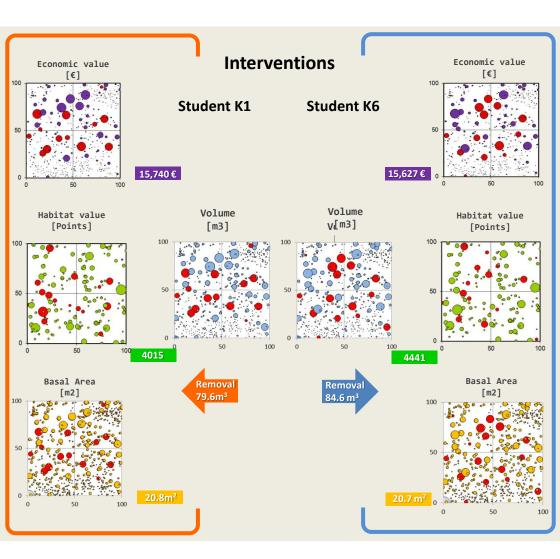
The **economic value** (in €) is estimated for each tree based on volume, tree assortments (timber quality and diameter) and corresponding local timber prices. Future economic values are estimated by taking into account expected future development and growth of each tree.

The **ecological value (in points)** is assessed for every tree on the basis of existing tree microhabitats, taking into account the rarity of each habitat and the duration for its development.



# **Example of interventions**

A comparison of two interventions is shown as a result of a virtual tree selection exercise in the M-scope 'Mooswald'. They highlight the different outcomes regarding economic and ecological values as well as the effects on the forest structure (basal area) .



Integrate+ is a demonstration project funded by the German Federal Ministry for Food and Agriculture (BMEL) to establish a European network of demonstration sites for the integration of biodiversity conservation into forest management.

The Integrate+ project runs from December 2013 to December 2016 and builds on a partner network from research and practice with a focus on implementation of integrative management and enhancing transnational exchange of experiences.







European Forest Institute Regional Office EFICENT Wonnhaldestr. 4 79100 Freiburg, Germany

www.integrateplus.org info@integrateplus.org